Update to a NI 43-101 Technical Report on the Moolyella Lithium Property, Western Australia



Prepared for SunMirror AG Steinhauserstrasse 74 6300 Zug Switzerland

EurGeol Dr. Sandy M. Archibald, PGeo Aurum Exploration Services (Canada) Limited

October 1, 2022



IMPORTANT NOTICE

This report was prepared as a National Instrument 43-101 Technical Report, in accordance with Form 43-101, for SunMirror AB, by EurGeol Dr. Sandy M. Archibald, PGeo. The quality of information, conclusions, and estimates contained herein is consistent with: i) information available at the time of preparation, ii) data supplied by outside sources, and iii) the assumptions, conditions, and qualifications set forth in this report. This report is intended for use by SunMirror AG and is approved for filing as a Technical Report (or Competent Person's Report) towards an admission to trading on the Official Market (Amtlicher Handel) of the Vienna Stock Exchange (Wiener Börse). The Vienna Stock Exchange can rely on this report without risk.

Report Title: Update to a NI 43-101 Technical Report on the Moolyella Lithium Property, Western Australia

Issue Date: October 1, 2022

Report author: ...

EurGeol Dr. S. M. Archibald, PGeo Principal Geologist

> Aurum Exploration Services (Canada) Limited Durham Corporate Centre 105 Consumers Drive Whitby, Ontario Canada

TABLE OF CONTENTS

1	SUMN	/ARY	1						
2	INTRC	DUCTION	3						
	2.1	Terms of Reference, Scope & Purpose of Report	3						
	2.2	Sources of Information & Data	3						
	2.3	Visit to the Property by the Qualified Person	4						
3	RELIA	NCE ON OTHER EXPERTS	4						
4	PROP	ERTY DESCRIPTION & LOCATION	4						
	4.1	Size and Location	4						
	4.2	Mineral Tenure	5						
5	ACCES	SIBILITY, CLIMATE, LOCAL RESOURCES, INFRASTRUCTURE AND PHYSIOGRAPHY	9						
	5.1	Accessibility	9						
	5.2	Climate	9						
	5.3	Local Resources	. 10						
	5.4	Physiography	. 10						
6	HISTO	RY	. 11						
7	GEOL	DGICAL SETTING & MINERALIZATION	. 15						
	7.1	Regional Geology and local Geology	15						
	7.1	Property Geology	16						
	7.2	Mineralization	. 18						
8	DEPO	SIT TYPES	. 22						
9	EXPLC	RATION	. 23						
	9.1	Geological Mapping and Verification	.24						
	9.2	Rock Chip Sampling	. 26						
	9.3	Shallow Soil Sampling	. 27						
	9.4	Petrographic Study	. 28						
10	DRILL	NG	. 30						
11	SAMP	LE PREPARATION, ANALYSES & SECURITY	. 30						
12	DATA	VERIFICATION	. 30						
13	MINE	RAL PROCESSING & METALLURGICAL TESTING	. 30						
14	MINERAL RESOURCE ESTIMATES								
15	ADJA	ENT PROPERTIES	.31						
16	OTHE	R RELEVANT DATA & INFORMATION	. 33						
17	INTER	PRETATIONS & CONCLUSIONS	. 36						
18	RECO	MMENDATIONS	. 37						
19	REFER	ENCES	.39						

List of Tables

Table 4-1: Property Tenure Corner Point Coordinates	7
Table 4-2: Summary details of the Moolyella exploration licence	8
Table 9-1: Summary statistics of select elements from rock samples	
Table 9-2: Significant assays from the chip sampling program	
Table 9-3: Significant assays from the chip summary program	27
Table 15-1: Archer Mineral Resources reported above a cut-off grade of 0.	6% Li₂O (Jones and Cody,
2020)	
Table 18-1: Summary of Proposed Expenditure	

List of Figures

Figure 4-1: Property Location
Figure 4-2: Property Tenure Map7
Figure 5-1: Property Location and Access Routes9
Figure 5-2: Average temperature, precipitation and rainfall at Marble Bar, WA, by month 10
Figure 5-3: Physiography of the Moolyella licence showing water in historic alluvial workings 11
Figure 6-1: Dryblowing tin at Moolyella (ca. 1921)12
Figure 6-2: Previous licences over current Moolyella licence (outlined in red)
Figure 7-1: Geological sketch map of the Pilbara Craton with the major pegmatite fields
Figure 7-2: Geological map of the Moolyella Property17
Figure 7-3: Pegmatites intruding the Fig Tree Gneiss17
Figure 7-4: Results of the sampling of pegmatite outcrop and subcrop by various operators 19
Figure 7-5: Sampling a flat-lying pegmatite in the licence area in 2016
Figure 7-6: Location of all bedrock RC drillholes on the Moolyella licences
Figure 7-7: Exterra geologist resampling discarded Lithex Resources' RC chip samples from
Pegmatite Gully21
Figure 8-1: Schematic diagram for an idealised pegmatite swarm illustrating the spatial distribution
of different pegmatite types22
Figure 9-1: Geological map of the licence area showing the location of the geochemical samples
by Geonomik23
Figure 9-2: A series of outcropping shallow easterly dipping spodumene-bearing pegmatites over
a distance of 1 km24
Figure 9-3: Gently folded pegmatite outcrop (approximately 2 m wide) at Pegmatite Gully 25
Figure 9-4: No outcrop is present on prospective areas, such as Area 2, located at the margin of
the Moolyella monzogranite25
Figure 9-5: Location and results of rock chip sampling program27
Figure 9-6: Location and results of limit soil sampling program
Figure 9-7: Petrography sample locations
Figure 9-7: Photomicrograph of pegmatite Sample 3
Figure 15-1: Location of the adjacent Marble Bar Project and Archer Mineral Resource (Global
Lithium)

Standard Units & Abbreviations

%	Percent
<	Less than
>	Greater than
٥	Degree
°C	Degrees Celsius
μm	Micrometre (micron)
a	· · · · ·
Be	Beryllium
cm	Centimetre
СР	Competent Person
g	
GPS	Global Positioning System
h	
in	
k	
kg	
km	
km ²	Square kilometre
kt	Thousand tonnes
Li	Lithium
m	Metre
M	Million
m ²	Square metre
Ma	Million years ago
mm	Millimetre
NI 43-101	National Instrument 43-101
P.Geo Profe	essional Geologist (Canadian/Irish Designation)
ppm	Parts per million
pXRF	Portable X-Ray Fluorescence
QP	Qualified Person
REE	Rare Earth Elements
Sn	Tin
t	Tonne (metric, 1,000 kg = 2,205 lbs)
Та	Tantalum
W	Tungsten

1 SUMMARY

This report was commissioned by SunMirror AG ("SunMirror") with offices at Steinhauserstrasse 74, 6300 Zug, Switzerland, and was prepared by EurGeol Dr. Sandy M. Archibald, P. Geo. The author is a "qualified person" who is "independent" of SunMirror within the meaning of National Instrument 43-101 – Standards of Disclosure for Mineral Projects. As an independent geologist the author was asked to undertake a review of the available data and recommend (if warranted) further work on the Moolyella Lithium Property (the "Property"). The purpose of this report is to summarize historic work carried out on this property to be used in a prospectus towards admission to trading on the Official Market (Amtlicher Handel) of the Vienna Stock Exchange (Wiener Börse).

The Moolyella Property consists of one exploration tenement covering an area of approximately 93 km² and is located in East Pilbara Shire, Pilbara Region, Western Australia. The tenement is owned by Lithium 1 Pty Ltd, which is a wholly owned subsidiary of SunMirror.

Alluvial cassiterite (SnO₂) was first identified in the Moolyella area in 1898 during exploration for alluvial and bedrock gold. Mining took place from 1898 until 1986 in the ore field, with a few brief hiatuses, and it is estimated that nearly 8,000 tonnes of tin concentrate was recovered. The tin grades at Moolyella, 2.40 kg/m³, represent some of the highest alluvial tin grades in the World. Approximately 141 tonnes of tantalite ((Fe,Mn)Ta₂O₆) ore and concentrates were also recovered in these operations, confirming the presence of tantalum in the area. Mining and exploration focused exclusively on tin.

The source of the tin mineralization is the Moolyella Monzogranite (2830 Ma), which has intruded older Archean orthogneisses of the Fig Tree Gneiss Group (3490-3460 Ma) and the Johansen Monzogranite (3131-3307 Ma). The Fig Tree Gneiss and the Johansen Monzogranite comprise the Mount Edgar Batholith, which is a gneiss-granitoid complex surrounded by contemporaneous greenstone belts. The highly evolved (fractionated) Moolyella Monzogranite has produced aplite dykes, greisen, and pegmatite sheets, all of which contain elevated concentrations of incompatible elements such as tin (Sn), tantalum (Ta), niobium (Nb), tungsten (W), and lithium (Li). Weathering of low-angle pegmatite sheets (varying in thickness from a few centimetres to 3 m) and greisen zones at the edge of the monzogranite resulted in the formation of the Sn placer deposits.

Most of the early exploration on the tenement focused on alluvial and eluvial tin, but Endeavour Resources targeted bedrock mineralization in an 18-hole drilling program in 1981-1982. Endeavour intersected numerous pegmatites with grades varying between 10 and 6,750 ppm (0.675%) Sn, 4 to 110 ppm Nb, and 10 to 120 ppm Ta. The best intercept recorded was 12 m averaging 1,099 ppm Sn. Samples were not analysed for lithium (or rare earth elements).

In 2011 Lithex Resources conducted the first exploration for lithium on the tenement while exploring for tin. Lithex identified lithium-bearing pegmatites in outcrop at Pegmatite Gully and Eluvial Gully with the two highest lithium concentrations of 1.25% and 1.06% Li₂O. A 19-hole follow-up reverse circulation (RC) drilling programme in 2012 in the same area confirmed the presence of lithium pegmatites at depth. Most holes contained short (1 to 6 m) intercepts of mineralization greater than 0.15% Li₂O, with the highest-grade interval being 3 m @ 0.30% Li₂O

(from 55 m) in drillhole NERC005. In 2014 Exterra Resources worked the property and conducted limited exploration, including reanalysis of Lithex RC reject samples, and outcrop sampling of lepidolite-bearing pegmatites. The best assay results returned 1.98%, 0.75% and 0.15% Li₂O from the Pegmatite Gully area. The last exploration on the tenement was in 2018, when Duketon reported the results from pegmatite outcrop sampling that returned one sample with 0.98% Li₂O.

Since being awarded the Moolyella licence in December 2020, Lithium 1 has performed a reconnaissance exploration program consisting of checking outcrops in areas of areas of previously identified lithium mineralization, potential areas of mineralization, and undertook a petrographic study of potentially lithium-bearing pegmatites. Spodumene-bearing pegmatites have been identified on the permit containing 1.33% Li₂O. Additional work has included environmental assessments pertaining to flora and fauna, and Aboriginal heritage, which show that work can be performed on the licence with little or no disruption to wildlife or heritage sites.

Based on reviews of historic exploration, the Moolyella tenement is considered highly prospective for presence of additional lithium-bearing pegmatites. A two-stage, contingent, work program is recommended for the property. A work program consisting of an airborne geophysical (magnetic, radiometric) surveying, lithogeochemical sampling, and mineralogical studies are proposed for Phase One. RC drilling, if warranted, will take place in Phase Two. The cost estimate for the Phase One program is €148,500. If warranted, the cost for Phase Two is €421,200, for a total work programme cost of €569,700.

2 INTRODUCTION

2.1 Terms of Reference, Scope & Purpose of Report

In September 2022, SunMirror AG ("SunMirror") retained Aurum Exploration Services (Canada) Limited to update a previous technical report in accordance with the requirements and standards of National Instrument 43-101, '*Standards of Disclosure for Mineral Projects*', for the Moolyella Lithium exploration project currently held by Lithium 1 Pty Ltd ("Lithium 1"). SunMirror is a Swiss-based mineral exploration company focused on exploration of strategic minerals (gold, iron ore and technology minerals). SunMirror is using this report to substantiate that additional work has been performed on the Moolyella property since the original report was produced in June 2021, and a previous updated document in January 2022. This report may be used as an investor project update document on the Official Market (Amtlicher Handel) of the Vienna Stock Exchange (Wiener Börse). Additional information about SunMirror can be viewed at the company's website www.sunmirror.com.

The technical report was successfully completed in October 2022 and the author is responsible for the entire report.

The primary objectives of this report are to:

- consolidate and review all available past and present work
- identify risks and opportunities for the project
- make recommendations for a path forward and for further work

This report was prepared in accordance with the requirements and standards for disclosure of the stock exchanges overseen by the Canadian Securities Administrators, namely, NI 43-101, Companion Policy 43-101CP, Form 43-101F and the Canadian Institute of Mining, Metallurgy and Petroleum ("CIM") Standards on Mineral Resource and Reserves – Definition and Guidelines.

2.2 Sources of Information & Data

The author prepared this report using information from the following sources:

- licensing data obtained from the permit holders, Lithium 1 Pty Ltd
- technical reports and data by previous tenement holders submitted to the Western Australian government as part of licensing and exploration expenditure obligations
- academic literature from peer reviewed journals and government reports
- press releases and presentations from publicly traded companies

The author has no reason to doubt the reliability of the information provided by SunMirror or the other sources listed.

2.3 Visit to the Property by the Qualified Person

Due to the COVID-19 pandemic it was not possible to perform a site visit to the Property.

3 RELIANCE ON OTHER EXPERTS

This evaluation of the Moolyella Property is partially based on historical data derived from Western Australian Mineral Exploration (WAMEX) assessment files and their regional reports that are derived from https://www.wa.gov.au/service/natural-resources/mineral-resources/access-the-wamex-database. Rock sampling and assay results are critical elements of this review. The description of sampling techniques utilized by previous workers is poorly described in the assessment reports and, therefore, the historical assay results must be considered with prudence.

The author relied heavily on the results of the recent field work performed by Arnel Mendoza (Principal Geologist of Geonomik) and Essam Wahdan (Geological Consultant) on behalf of SunMirror AG.

As of the date of this report, the author is not aware of any material fact or material change with respect to the subject matter of this technical report that is not presented herein, or which the omission to disclose could make this report misleading.

4 PROPERTY DESCRIPTION & LOCATION

4.1 Size and Location

The Moolyella lithium-tin (Li-Sn) Project is situated in East Pilbara Shire, which is one of the four local government areas in the Pilbara region of Western Australia (Figure 4-1). East Pilbara Shire has a surface area approximately 380,000 sq. km.

The Moolyella tenement covers an area of 9277.30 hectares (92.773 sq km²) and is located 1270 km north-northeast from Perth (pop. 2,125,114), 160 km southeast of Port Hedland (pop. 14,320), and 15 km east of the settlement of Marble Bar (pop. 174).

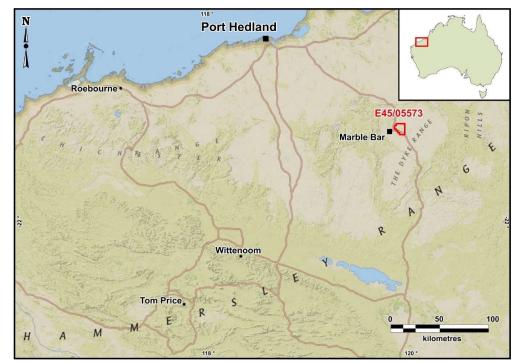


Figure 4-1: Property Location

Source: drafted by Archibald, 2021

4.2 Mineral Tenure

4.2.1 General Tenure Rights

All mineral rights in Western Australia are held by the Crown and are administered by the Department of Mines, Industry Regulation and Safety. *The Mining Act 1978 (WA)* is the principal statute governing mining in Western Australia and allows people to apply for rights to explore for and extract minerals. These rights, including prospecting licences, exploration licences, retention licences and mining leases, are known collectively as "mining tenements".

A prospecting licence (tenement) covers a maximum area of 200 hectares (2 km²) and entitles a person to enter land to prospect for minerals and to undertake activities necessary for that purpose. These activities include drilling bores, digging trenches and pits, taking samples for testing, and taking water. Prospecting licences are valid for four years, with the possibility of renewal for an additional four-year extension under certain circumstances.

An exploration licence permits a person to enter land and to undertake exploration activities. These activities may include extraction of a relatively small quantity of material to test the quality of the resource. The main difference between a prospecting licence and an exploration licence is that an exploration licence can apply over a large area (up to 21,700 ha / 217 km²) and is made up of pre-determined graticular blocks. The initial term of an exploration licence is five years; however, if the Department of Mines and Petroleum ("DMP") is satisfied that grounds exist, it may be extended once for five years, and by further periods of two years.

If a prospecting or exploration licence holder identifies potential economic mineralization on the licence area but need more time to determine the feasibility of extraction, then they can apply to convert the licence to a retention licence. This gives the licence holder more time to evaluate the resource, develop plans, obtain finance, or wait for better economic conditions. During this period, the holder may have to comply with an approved work programme and may be required to demonstrate why a mining lease has not been made.

To commence commercial mining production, a person must have a mining lease. The holder of a mining lease can mine the land, extract minerals and conduct any other operations that are necessary for that purpose. A mining lease may be granted for a term of up to 21 years and is renewable for further 21-year periods.

An application for a mining lease must either be accompanied by a mining proposal or a mineralization report and a supporting statement. A mining proposal is submitted to the DMP for the purpose of assessing the environmental impacts of a proposal. The DMP will also consult with other departments regarding the impacts of the proposal. If it does not trigger referral to the Environmental Protection Authority ("EPA") and is approved by the DMP, the mining proposal is used to determine the conditions on the mining lease.

Exploration licence and mining lease holders are required to contribute towards the Mining Rehabilitation Fund Levy (MRF). The MRF levy is calculated annually based on the disturbance data for tenements.

Under the Mining Regulations 1981 Agreement Acts, Western Australia royalty rates for spodumene (lithium) and tantalum are 5%, and tin is 2.5% *ad valorem*.

Lithium 1 has reported it is not aware of any significant factors and risks that may affect access, title, or the right or ability to perform work on the property.

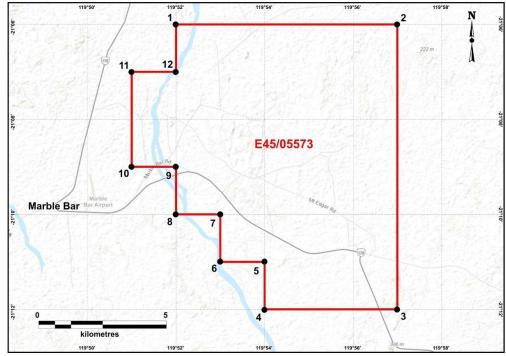
4.2.2 Moolyella Licence Tenure Rights

The property consists of a single exploration licence granted to Lithium 1 Pty Ltd on December 23, 2020, for a period of five years. The licence area is outlined in Figure 4-2 and corner point presented in **Table 4-1**. There is no requirement to survey or mark the corner points on the ground under the Mining Law. A summary of the key details is presented in **Table 4-2**.

The licence was issued primarily for lithium (Li) and tin (Sn) and associated elements including beryllium (Be), niobium (Nb), rubidium (Rb), tantalum (Ta) and rare earth elements (REE), and secondary mineralization for zinc (Zn), lead (Pb), silver (Ag), and gold (Au).

If the project proves to be economic, the government will levy a royalty on the project of 2.5% for Sn, and 5.0% for Li and Ta (and the metallic minerals if sold as a concentrate).





Source: Archibald, 2021

	Geographic	coordinates	Grid coordin	ates (Zone 50)	Grid coordina	tes (Zone 51)
Node	Latitude (South) Longitude (East)		Easting	Northing	Easting	Northing
1	21° 06' 00.01"	119° 51' 59.99"	797823	7664101	174453	7663578
2	21° 05' 59.99"	119° 56' 59.98"	806486	7663943	183117	7663747
3	21° 12' 00.01"	119° 56' 59.98"	806280	7652864	183330	7652667
4	21° 12' 00.01"	21° 12' 00.01" 119° 54' 00.00"		7652960	178135	7652566
5	21° 10' 59.99" 119° 54' 00		801120	7654807	178099	7654413
6	21° 11' 00.01"	119° 53' 00.00"	799388	7654838	176367	7654379
7	21° 09' 59.99"	119° 53' 00.01"	799422	7656685	176331	7656226
8	21° 10' 00.00"	119° 52' 00.00"	797690	7656716	174599	7656192
9	21° 09' 00.01"	119° 51' 59.99"	797723	7658562	174562	7658038
10	21° 08' 59.98"	119° 50' 59.99"	795991	795991 7658594		7658004
11	21° 07' 00.00"	119° 50' 59.98"	796057	7662286	172756	7661697
12			797790	7662255	174489	7661732

Table 4-1: Property Tenure Corner Point Coordinates

Tenement No.	Status Type Area (km ²)		Expenditure commitment (Aus\$)	Grant Date	Expiry date	
E45/5573	Granted	Exploration	92.773	29,000	23/12/2020	22/12/2025

Table 4-2:	Summary	details of	the Moolyella	exploration licence
------------	---------	------------	---------------	---------------------

4.2.3 Current Agreement

The Moolyella licence is owned by Lithium 1 Pty Ltd, which is a wholly owned subsidiary of SunMirror Group. Therefore, SunMirror has full rights to the licence.

4.2.4 Obligations on the Property

Based on the amounts stated in **Table 4-1**, Lithium 1 has a committed expenditure of A\$29,000 in the next annual period (December 2021 to December 2022). The licence also has a rent of approximate A\$4,000 per annum, which has been paid for 2022.

4.2.5 Surface Rights and Access

Surface rights can be held by the State, local authorities, or held by individuals. Holding an exploration licence does not automatically grant the owner surface access rights. Permission must be granted by the surface rights holder, including local pastorals and indigenous groups. This has not been an issue with Lithium 1 or previous operators in the area.

4.2.6 Environmental Liabilities

The author is not aware of any existing environmental liabilities related to the Moolyella property. The company also reports that they unaware of any environmental liabilities and will be contributing to the Mining Rehabilitation Fund Levy as stipulated under the mining law.

4.2.7 Exploration Permits and Significant Risk Factors

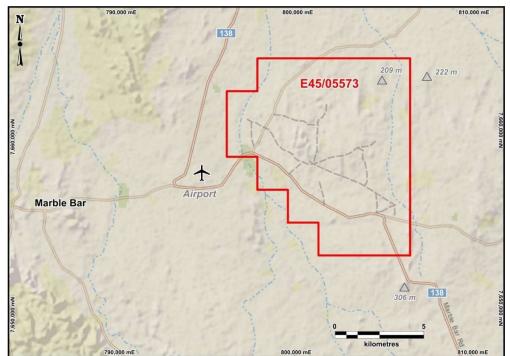
The author is not aware of any significant factors and risks that may affect access, title, or the right or ability to perform work on the property. In addition, Lithium 1 has reported that it is not aware of any significant factors and risks that may affect access, title, or the right or ability to perform work on the property. There are no permits on the properties, nor is any required for the initial recommended work program. If drilling is performed in Phase 2 an application for a drilling permit will be made.

5 ACCESSIBILITY, CLIMATE, LOCAL RESOURCES, INFRASTRUCTURE AND PHYSIOGRAPHY

5.1 Accessibility

The settlement of Marble Bar (pop. 172, 2020) is located 18 km to the east of the licence and is on the paved 138 highway. This highway bisects the southern part of the licence, and the access to the western and southern parts are via unpaved tracks. The northeastern part of the licence does not have marked tracks, but vehicle access is possible. Marble Bar boasts a 1,200 m paved runway, which is generally used for charter flights to service the nearby goldfields. The closest schedule airline service is to Port Hedland (200 km by paved road), which is serviced by three airlines with several flights per day.





Source: Archibald, 2021

5.2 Climate

The East Pilbara region has a hot desert climate (Köppen BWh), which is characterized by extremely high summer temperatures and large daytime temperature variations. December and January are the hottest months with maximum temperatures near or above 40°C, and record high of 49.3°C (120.7°F) recorded at Marble Bar. Annual rainfall varies between 1 and 93 mm, August to October are the driest months, and there is an average of 10.5 hours of sunshine a day over the entire year.

Incidentally, Marble Bar holds the record for being the hottest town in Australia. For 161 consecutive days (from October 31, 1923, to April 7, 1924), the temperature never dropped below $37.8^{\circ}C$ (100°F).

	Jan	Feb	Mar	Apr	May	June	July	Aug	Sept	Oct	Nov	Dec
Avg. Temp (°C)	32.5°C	31.5°C	30.6°C	28.6°C	23.8°C	19.7°C	19.6°C	21.8°C	25.8°C	30.2°C	31.9°C	33°C
Min. Temp (°C)	26.5°C	25.9°C	25.2°C	22.6°C	18.1°C	14.2°C	13.4 °C	14.7 °C	18 °C	22.5 ℃	24.3 °C	26.2°C
Max. Temp (°C)	39.5°C	37.9°C	36.7°C	34.9°C	30.2°C	26.1°C	26.4°C	29.2°C	33.5°C	37.8°C	39.5°C	40.4°C
Precipitation / Rainfall mm	71	93	56	14	19	19	14	4	1	2	3	28
Humidity (%)	40%	44%	41%	31%	31%	37%	33%	25%	22%	22%	25%	32%
Rainy days (d)	6	6	4	1	1	1	1	0	0	0	1	3
avg. Sun hours (hours)	11.2	10.6	10.2	10.1	9.7	9.4	9.6	10.2	10.7	11.3	11.7	11.9

Figure 5-2: Average temperature, precipitation and rainfall at Marble Bar, WA, by month

Data from Climate-data.org

5.3 Local Resources

The distance from the central part of the licence to Marble Bar is 18 km, and from there 200 km to the deep-water port and container terminal at Port Hedland via the paved 138 highway and National Highway 1. The electrical power supply for Marble Bar is unknown, but if a mine did operate in the region, it would likely be powered by diesel generators.

5.4 Physiography

The licence is located within the Dyke Range of the eastern Pilbara (Figure 4-1). Topographically the area consists of gently rolling low hills with an elevation difference for 55 m, with the topography controlled by the underlying granite intrusive bodies. The maximum elevation is recorded at the centre of the licences (245 m), and the lowest point is the water course of Brockman Creek which is present on the western part of the licence. Brockman Creek is a tributary of the Talga River, and only flows in periods of high rainfall. Standing bodies of water are present in the west season, particularly associated with the old alluvial cassiterite workings (**Figure 5-6**).



Figure 5-3: Physiography of the Moolyella licence showing water in historic alluvial workings

Source: Exterra Resources Limited, 2016

6 HISTORY

The first recorded claim in the Moolyella licence was for gold in 1896 near Brookman Creek, and in 1898 alluvial cassiterite (SnO₂) was discovered. In situ pegmatites were also discovered at this time. Production records are poor, but it appears that 76.5 tonnes of cassiterite were recovered from the alluvial gravels in the first year of operation (Blockey, 1980). Peak production occurred in 1907 when 585 tonnes of cassiterite was recovered. Mining operations were reduced and ceased production by 1921, and after a brief hiatus the field was work from 1927 to 1934 by local First Nations People. Small placer operations were consolidated when the Mineral Concentrates Limited cooperative was formed in 1958, which was then taken over by Kathleen Investments Pty Ltd in 1964. Tin mining operations at Moolyella area were generally continuous from their discovery in 1898 until 1986. By 1978 the Moolyella field had produced a total of 8,864 tonnes of tin concentrate (Ferguson and Ruddock, 2001) and from approximately 3.2 x 10⁶ m³ of placer. The tin grades at Moolyella, 2.40 kg/m³ represent some of the highest alluvial tin grades in the world (ranked 9th out of 63 tin fields; Bliss and Menzies, 1995). The Moolyella field has also produced approximately 9,000 ounces of gold (1887-1983), and 141.35 tonnes of tantalite ore and concentrates that contained 50.0 tonnes of Ta_2O_5 (Ferguson and Ruddock, 2001). Endeavour Resources reported that the tin concentrate contained 3.5 to 4% Ta₂O₅.

Between 1965 and 1985 Endeavour Resources Ltd performed mining and exploration for alluvial, eluvial, deep lead and pegmatite hosted tin-tantalum mineralization (Figure 6-2). The exploration work resulted in the identification of several alluvial and eluvial tin-tantalum deposits, employing

widely spaced costeaning (deep pitting with underground drifting along the vein), pitting, and some auger drilling.

Vertical holes drilled by Endeavour in 1981 in the Pegmatite Gully and Universal Gully prospects indicated thin pegmatites less than three metres wide that dip east at between 5° and 20°. Lithium concentrations were recorded as being from 70 ppm to 500 ppm with an average 250 ppm (Turner, 1981). The fall in tin prices in 1985 resulted in the cessation of alluvial mining operations in 1986.

Figure 6-1: Dryblowing tin at Moolyella (ca. 1921)



Source: E. L. Mitchell, 1921 (State Library of Western Australia)

Between July 1989 and October 1991 **Viking Resources**, a wholly owned subsidiary of Centramin Limited held a licence which covered the current licence area (Figure 6-2). Viking's work focused on reappraising the alluvial and eluvial Sn targets identified by Endeavour and identified an exploration target of 1.40 to 1.55 million cubic metres, for between 934 and 1,040 tonnes of raw tin concentrate.

In October 1992 **Jervois Mining N.L.** (Jervois) were awarded licence E45/1275 that covered approximately 90% of the current licence area (Figure 6-2). Jervois assessed the potential for tintantalum placer extraction (McKenna, 1993). No field work was performed and due to poor metal prices, the permit was relinquished after one year.

Between November 2000 and June 2014, the southern part of the licence area was held by REM PTY Ltd and operated by **Altura Exploration Pty Ltd** (Figure 6-2). Work over this period consisted of reviewing previous work, a reconnaissance survey focusing on tin and tantalum, although

lithium was also mentioned in their commodity focus (Trautman, 2013; Bourke, 2014). No meaningful exploration was performed in this reporting period.

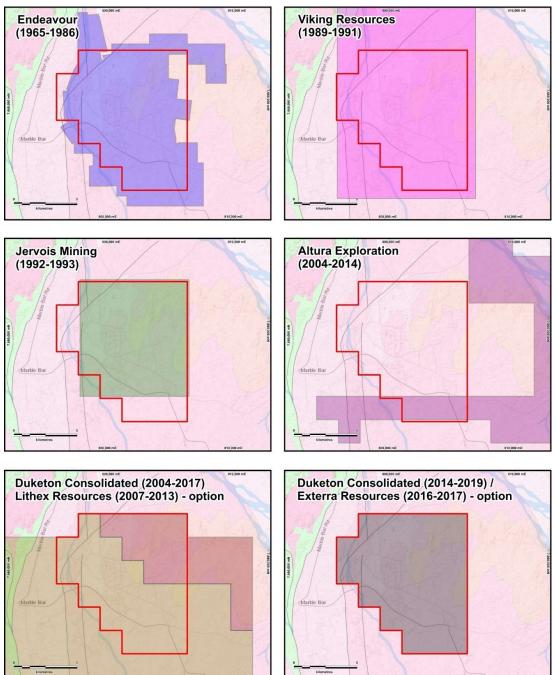


Figure 6-2: Previous licences over current Moolyella licence (outlined in red)

Source: Redrawn from GIS data from Department of Mines, Industry Regulation and Safety, 2021

Between 2004 and 2009 **Duketon Consolidated** Pty Ltd (Duketon) held approximately 70% of the Moolyella licence area, but no assessment reports were lodged to determine what work, if any was performed.

From November 2007 to October 2013, **Lithex Resources** (Lithex) held large parts of the current licence area in conjunction with Duketon (Figure 6-2). Work during the period comprised of geological mapping, rock chip sampling, auger drilling of tailings stockpiles, and RC drilling of hard rock targets at Eluvial Gully (previously know as Universal Gully by Endeavour Resources) and Pegmatite Gully. Based on the results of the auger drilling programme Lithex identified a JORC compliant Inferred Mineral Resource (not verified by the author of this report) of 1.9 million tonnes with a grade of 160 ppm Sn and 20 ppm Ta from eight historic tailing stockpiles.

The drill logs from Lithex's 2012 drilling program at Pegmatite Gully and Eluvial Gully indicated the presence of 11 pegmatite bodies with downhole thicknesses of 10 m or greater, with the widest intercept being 25 m (Borg, 2012). All of Lithex's RC holes were drilled at an angle of 60° to the west, with lengths varying from 30 to 160 m (average 107.5 m). The widest intersections were all at Pegmatite Gully East. Assay data from the drilling indicates a maximum Li₂O value of 0.36% (3,600 ppm) over 2 m from a depth of 56 m (NERC005). Lithex also performed auger drilling in areas of alluvial and eluvial cover, with some of the auger holes showing elevated values of caesium and rubidium. Lithex did not follow-up with additional drilling and confined their work to limited rock chip samples (Borg, 2014 and 2015).

In September 2014, the current licence was licensed by Duketon and held until September 2019. The licence optioned first to Lithex (see above), and then to **Exterra Resources** (Exterra) between April 2016 and April 2017 (Figure 6-2). Exterra completed desktop studies on the previous data, which included including determining areas of interest and target zones within geologically prospective environments. This was primarily using aerial photographs of outcrop locations. Two field programmes were conducted, which included geological mapping, rock chip and drill spoil geochemical sampling (from Lithex collar points), with follow-up data compilation, analysis, and reporting. Resampling of three Lithex RC spoil rejects returned maximum Li₂O concentrations of 0.228% (P6RC01-01), 0.176% (P6RC03-01) and 0.146% (P6RC05). These samples are in reasonable agreement with the results reported by Lithex. Limited prospecting (11 rock chip samples) collected from lepidolite-bearing pegmatites, with the best assay results returning 1.98%, 0.75% and 0.15% Li₂O from the Pegmatite Gully area (Jones, 2017).

In 2018 it appears the property was returned to Duketon, and the company performed limited field mapping and rock chip sampling in June-July 2018. A total of 14 outcropping pegmatite samples were collected and analysed for Li, Sn and Ta (Cornelius, 2018; Giles, 2019). Lithium concentrations ranged from 16 to 3,160 ppm (0.980% Li₂O) with an average of 500.5 ppm, tin ranged from 10 to 710 ppm (average 99 ppm), and tantalum from 1 to 68.5 ppm (average 25 ppm).

7 GEOLOGICAL SETTING & MINERALIZATION

7.1 Regional Geology and local Geology

The Moolyella lithium project lies within the Archean North Pilbara Craton (Figure 7-1) that formed during two major periods from approximately 3530 to 3240 Ma (Pilbara Supergroup) and from 2,970 to 2,930 Ma (De Gray Supergroup; Smithies et al., 2005, van Kranendonk et al. 2006). Structurally the craton consists of large, domal, multiphase granitoid-gneiss complexes bordered by curving synformal to monoclinal greenstone belts (Hickman, 1983, Griffen, 1990, Barley, 1997; Blewett, 2002). The granitoid-gneiss complexes were emplaced over a similar, but slightly younger time span (2890 to 2830 Ma) than the greenstones belts (Champion and Smithies, 1998). The greenstone belts in the eastern part of the Pilbara Craton belong to the 12 km thick Warrawoona Group, and range in age from ~3530 Ma to ~3430 Ma. Several volcanogenic cycles are present within the Warrawoona Group comprising of laterally extensive units of ultramafic, tholeiitic, and felsic lava with minor shallow-water sediments and banded iron formations. The Warrawoona Group is overlain by the sediment-dominated Gorge Creek Group as turbidites or coarser clastics restricted to small, intracratonic, fault bounded basins between the batholithic domes (Williams and Collins, 1990). The major rock units of the Warrawoona Group wrap around the granitoid-gneiss complex for wrap around the granitoid-gneiss complex for the Batholith, in response to superimposed deformation.

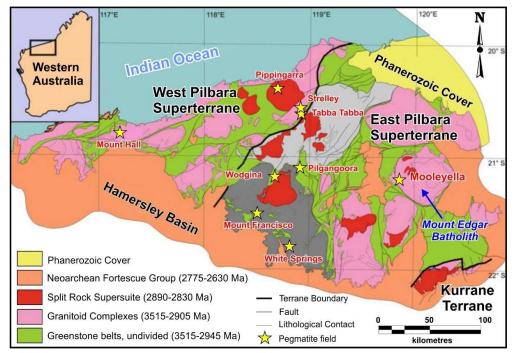


Figure 7-1: Geological sketch map of the Pilbara Craton with the major pegmatite fields (yellow stars)

Source: Redrawn from Dittrich et al., 2019

The Mount Edgar Batholith is a composite gneiss complex that has been intruded by seven variably deformed granite suites. Whole-rock Sm-Nd model ages of 3280 to 3310 Ma have been obtained on the "gneisses" (Collerson and McCulloch, 1983) from the batholith, and U-Pb age of 3280 \pm 20 Ma on two foliated granites (Pidgeon, 1978). Intruding the gneiss complex is the "younger granite

suite" (ca. 2890 to 2830 Ma) and a 2760 Ma suite of small A-type granites and stocks of tourmalinerich S-type peraluminous granites (Smithies and Champion, 1989). It is these rocks that host lithium mineralization in the Pilbara Pegmatite Province, including the Pilgangoora, Wodgina, and Tabba Tabba lithium-tantalum pegmatite deposits (Sweetapple, 2000). Four main granites are recognised within the Mt Edgar Batholith: Callina (including the Homeward Bound Granite), Tambina (including Fig Tree Gneiss), Emu Pool (including Jenkin Granodiorite) and the Cleland and Split Rock Supersuite (which includes Moolyella Monzogranite). The Moolyella Monzogranite is the youngest granitic intrusion within the Mount Edgar batholith and is considered to be the source of the pegmatites hosting lithium, tantalum and tin mineralisation in the project area. Similar aged granites to the Split Rock Supersuite are considered to be the source of pegmatites hosting the Pilgangoora and Wodgina lithium and tantalum deposits (Sweetapple and Collins, 2002).

7.1 Property Geology

The Moolyella licence underlain by a series of orthogneisses and granitoids associated with the Mount Edgar Granite Complex adjacent to the Warrawoona Group greenstone belt rocks (Figure 7-1). The oldest and most extensive rocks underlying the property belong to the Tambina Supersuite (3490-3460 Ma) and comprise of the Fig Tree Gneiss. This unit is composed of highly metamorphosed and deformed banded metatonalite, metagranodiorite, local metatrondhjemite, monzogranite and syenogranite gneiss, and migmatite. Within the Fig Tree Gneiss, remnants of undivided Warrawooma Group greenstone lithologies have been mapped in the south of the licence (Figure 7-2). The second oldest rocks on the licence belong to the Jenkin Granodiorite (3313-3307 Ma) which is a member of the Emu Pool Supersuite (3325-3290 Ma). The Jenkin granodiorite occurs on the extreme west of the licence with a faulted contact and an intrusive contact and is a medium- to coarse-grained biotite granodiotite; it is locally foliated and is metamorphosed. Also intruding the Fig Tree Gneiss is another member of the Emu Pool Supersuite - the Johansen Monzogranite (3303 Ma). The Johansen Monzogranite is a medium- to coarsegrained, foliated biotite monzogranite, and is present in the northwest quadrant of the licence. The youngest major rock unit is the Moolyella Monzogranite (2830 ± 30 Ma; Pidgeon, 1978), previously termed the Moolyella Adamellite, which belongs to the Split Rock Supersuite (2890-2830 Ma). The Moolyella Monzogranite is a massive to weakly foliated medium-grained muscovite-biotite monzogranite and occurs in the northeast guadrant of the licence. Three late phases of the monzogranite emplacement are aplite dykes, greisen lenses, and pegmatite veins. The aplite dykes were intruded along the joints of the monzogranite and are composed of albite, quartz and green mica (fuchsite?). The greisen forms small joint controlled pipes within the monozogranite and as lenses up to 50 m long or close to the contact of the granite in the Fig Tree Group orthogneisses. The greisen comprises of quartz and muscovite, with accessory fluorite. Blockley (1980) notes that note cassiterite was detected in samples of the greisen, and the distribution of the tin workings suggests that they greisen is not the source of the alluvial cassiterite. The pegmatites associated with the Moolyella Monzogranite intrude the Fig Tree Gneiss (Figure 7-3), have a north-trending strike, and dip between 10 and 40° to the east. They are best exposed in the hills at the head waters of Moolyella Creek, where, over an area of about 3 sq. km, they make up about 15 to 20% of the total rock (Blockley, 1980). The pegmatite sheets vary from a few centimetres up to 3 m in thickness and are present over distances over 300 m. Mineralogically the are composed of microcline and quartz, with accessory spessartine garnet,

green muscovite, cassiterite, zinnwaldite and lepidolite (both lithium-bearing micas), fluorite, tantalite, and magnetite (Figure 7-4).

Figure 7-2: Geological map of the Moolyella Property (GSWA 250k geological map). 800,000 mE 805,000 mE Sn (alluvial workings) N Ta (alluvial workings) Johansen Moolyella 4 ☆ Li (alluvial workings) Monzogranite Monzogranite (3313-3307 Ma) Li-Nb-Ta-W-Mo (drilling / (2831 Ma) outcrop) Wattawoona Group Basalt (3530-3430 Ma) Fig Tree Gneiss (3490-3460 Ma) Marble Bar Jenkin Nm ,655,000 Granodiorite Sn, (3313-3307 Ma) kilometres 805.000 m 795.000 ml 800.000 m

Source: Archibald, 2021, after Geological Survey of Western Australia (Hickman, 2009)

Figure 7-3: Pegmatites intruding the Fig Tree Gneiss



Source: Exterra, 2016



Figure 7-4: Pegmatite containing coarse columbite-tantalite (coltan)

Source: Exterra, 2016

The youngest rocks on the licence are northeast- and east-west trending dolerite dykes of uncertain age.

Quaternary alluvial and colluvial is present in the southern and western part of the licence and is associate with the general north-south drainage trend. Weathering of the pegmatites form alluvial cassiterite and columbite-tantalite (coltan) deposits.

Six pronounce north-south trending faults and one northeast-trending fault are present on licence. Only minor offsets are noted in the dolerite dykes, and no displacement with in the Moolyella monzogranite.

7.2 Mineralization

Forty-one unique mineral showings occur within the licence area, with the majority of these being alluvial tin workings/mines, thus forming the Moolyella Tin Field (Figure 7-2). All lithium and tantalum occurrences are associated with the placer tin, whereas the niobium occurrences are associated with bedrock tin, lithium, tungsten, and molybdenum. The alluvial workings varied in thickness from less than one metre to more than seven metres deep, with the placers present at the base of the alluvial sequence. As expected, the placers are present in the present water courses, but also occur as flat laying plateaus between the drainages. Eluvial (regolith-hosted) hosted cassiterite (tin) and tantalite-columbite are also present and are usually less than 0.5 m thick.

Gold mineralization occurs within the volcanic rocks of the Warrawoona Group greenstone belt 12 km to the northwest and west of the licence. Small amounts of alluvial gold (9,000 ounces) have been recorded from the Moolyella licence area during cassiterite mining.

As noted above, tin-tantalum±lithium-bearing pegmatites are associated with the Moolyella Monzogranite where it intrudes the Fig Tree Gneiss. The pegmatites occur over distances of over 300 m, dip to the east at shallow angles (10 to 40°) and vary from a few centimetres up to 3 m in thickness. The primary minerals containing elements of interest are cassiterite [SnO₂], zinnwaldite

 $[KLiFeAl(AlSi_3)O_{10}(OH,F)_2]$ and lepidolite $[K(Li,Al)_3(Al,Si,Rb)_4O_{10}(F,OH)_2]$, fluorite, tantalite $[(Fe, Mn)Ta_2O_6]$. So far, the only known occurrence of the primary lithium-bearing mineral, spodumene $[LiAl(SiO_3)_2]$, on the permit is at Pegmatite Gully (Geonomik, 2021). Spodumene is the primary lithium-bearing mineral at the Archer deposit, 5 km to the northwest of the permit (see Section 15).

Most of the previous exploration work on the bedrock pegmatites has taken place at Pegmatite Gully and Eluvium Gully by Lithex Resources, Exterra, and Duketon. This work consisted of bedrock chip (grab) samples, with 410 samples collected and analysed, and the drilling of 24 reverse circulation holes. Figure 7-5 illustrates the location of the samples collected and the concentration of lithium, tin and tantalum associated with the pegmatites. The best historic lithium grades were recorded at Pegmatite Gully (seven samples > 0.61% Li₂O) and an area 5 km to the south near Brockman Creek (three samples > 0.61% Li₂O, including the highest sample collect that contained 1.98% Li₂O). Sampling in 2021 by SunMirror recorded concentrations of lithium up to 1.33% Li₂O at Pegmatite Gully, and 0.67% Li₂O at Eluvial Gully (see Section 9 for additional information).

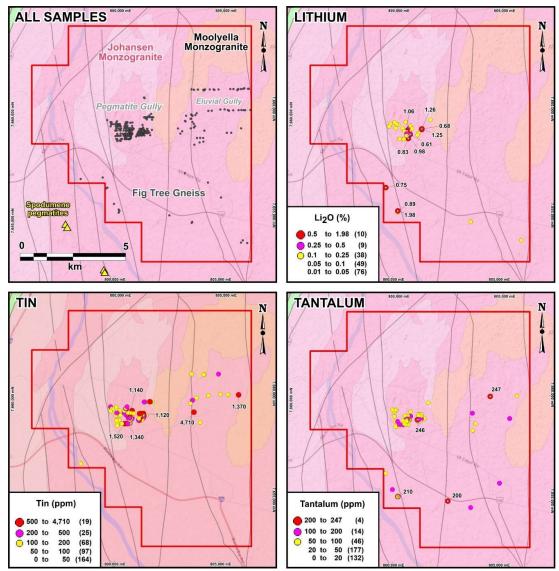


Figure 7-4: Results of the sampling of pegmatite outcrop and subcrop by various operators.

Source: Archibald, 2021, using data from Lithex (2012), Exterra (2017), and Duketon (2018).

In 2005, Moly Mines identified spodumene-bearing pegmatites during a tungsten-molybdenum exploration programme adjacent to the permit at Brockman Creek (Figure 7-5). Surface samples returned grades of up to 3.72% Li₂O, and RC drillholes contained intercepts of 4 m @ 1.52% Li₂O (from 14 m) and 3 m @ 1.63% Li₂O (from 32 m).

The highest tin concentration was recorded in Eluvial Gully (4,710 ppm Sn), but the greatest concentration was noted at the Pegmatite Gully area with five samples containing more than 1,000 ppm Sn. This was also the site of bedrock tin extraction and close to the area containing the greisen. As expected, tantalum concentrations (up to 247 ppm Ta) closely follow the tin grades, except for several elevated samples noted in the south of the licence. Some of these occurrences appear to be associated with mapped faults, which might open new target areas for follow-up work.



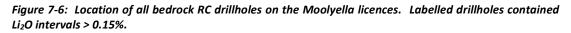
Figure 7-5: Sampling a flat-lying pegmatite in the licence area in 2016.

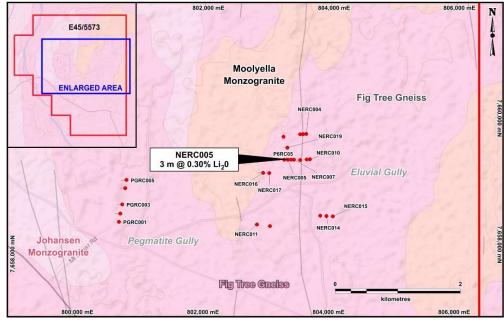
The only known bedrock drilling on the Moolyella licences was performed by Lithex in 2012, who drilled 19 RC holes at Eluvial Gully and 5 RC holes at Pegmatite Gully for a total depth of 2,581 m. From a total of 1920 m of drilling at Eluvial Gully only 19 intervals contained more than 0.15% Li₂O, with the widest zone being 6 m @ 0.21% Li₂O, and the highest grade 3 m @ 0.30% Li₂O. Within the lithium-rich intervals, tin reached a maximum concentration of 84.3 ppm, and tantalum 43.2 ppm intervals.

No lithium assays for the RC drilling at Pegmatite Gully appear to have been performed by Lithex, but Exterra were able to conduct limited sampling on discarded material at the drill site (Figure 7-7). This resampling and assaying showed that three of the five holes drilled contained intervals greater than 0.15% Li_2O (up to 0.19%) with the widest and highest lithium concentration being 4 m @ 0.19% Li_2O . The maximum recorded tin in RC chip samples from this area was 33.9 ppm, and tantalum was 25.8 ppm.

Source: Exterra, 2016

No mineral analysis was performed on the RC chips, so the mineral responsible for the elevated lithium concentration is unknown. Based on previous work at Moolyella it is probably zinnwaldite or lepidolite. It is critical to determine the lithium-bearing mineral(s).





Source: Archibald, 2021



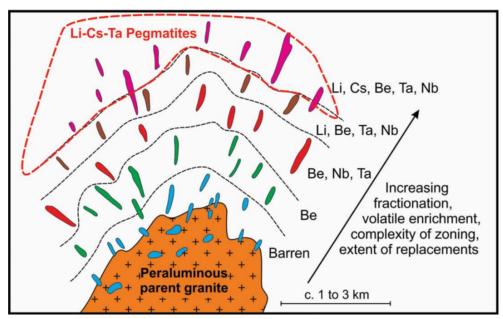
Figure 7-7: Exterra geologist resampling discarded Lithex Resources' RC chip samples from Pegmatite Gully

Source: Exterra, 2016

8 **DEPOSIT TYPES**

Granitic pegmatites host many important metals, including lithium, Cs, Sn, Nb, Ta, U, Th, and the rare earth elements (REE; Cerny 1993). Pegmatites that host economically significant concentrations of lithium belong to the Lithium-Caesium-Tantalum (LCT) family of pegmatites (Cerny et al. 2005). These deposits are typically low tonnage (< 1 Mt), and high-grade (>0.6% Li₂O), (Bradley et al., 2017b). The parent magmas of these pegmatites are dominantly peraluminous granitoids derived from melting of continental crust at depth (Cerny et al. 2005). Enrichment in lithium and other metals occurs because of extensive fractionation that concentrates these metals into the last magmatic components to crystallize. Pegmatites form as veins, dykes, and pods, and can vary in size from a few centimetres in width to tens of metres. Pegmatites are typically concentrated toward the tops of plutons (Bradley et al., 2017a). Lithium-Cs-Ta pegmatites are usually the most distal of all pegmatites from their parent granite (Figure 8- 1).

Figure 8-1: Schematic diagram for an idealised pegmatite swarm illustrating the spatial distribution of different pegmatite types



Source: Adapted after Muller et al., 2017

The Moolyella monzonite (adamellite) is a peraluminous granite which is undergone a high degree of fractionation. This fractionated (highly evolved) rock is an ideal source for incompatible elements, e.g., lithium, tantalum, tin, and tungsten. The presence of economic quantities of tin (and tantalum) derived from the pegmatites shows enrichment has occurred and suggests economic concentrations of lithium might also be present.

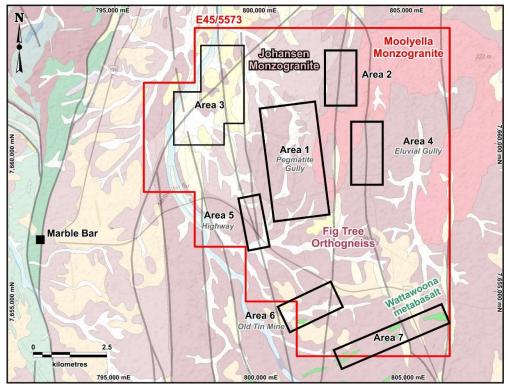
9 EXPLORATION

Upon completion of the original NI 43-101 technical report, SunMirror AG engaged Geonomik Pty Ltd (Geonomik) to undertake a field assessment of the Property. The site visit was performed between July 7 and July 13, 2021 and focused on fieldwork that consisted of geological observations of field contacts and pegmatite mineralization, and geochemical sampling of prospective mineralization.

Seven prospective areas were identified (Figure 9-1), and field investigations focused on the following items:

- Locate outcropping pegmatites and for each pegmatite outcrop, collect rock samples, measure the density, percentage and dimensions of pegmatite bodies.
- Investigate potential development of spodumene-bearing pegmatites where ENE trending Wattawoona metabasalts interfoliated with the Fig Tree orthogneiss.
- Investigate potential pegmatite development at the junction of N-S and NE-SW trending faults.
- Investigate junction area of N-S splay faults with the edge of the Johansen Monzogranite

Figure 9-1: Geological map of the licence area showing the location of the geochemical samples by Geonomik



Source: Archibald, 2021

9.1 Geological Mapping and Verification


Over a period of seven days, Arnel Mendoza (Principal Geologist of Geonomik) and Essam Wahdan (Geological Consultant) conducted geological due diligence on the Moolyella Property. Outcrops at seven locations (Figure 9-1) were visited to check the geology and perform lithogeochemical sampling. The fieldwork identified the presence of pegmatite veins at Pegmatite Gully (Area 1), Eluvial Gully (Area 4), Highway (Area 5), and Old Tin Mine (Area 6). Areas 2, 3, and 7 were also visited, but pegmatites were not observed either due to their absence (Areas 2 and 3), or due to poor exposure of bedrock (Area 7).

At Pegmatite Gully the pegmatites were 2 to 3 m thick with gentle dips (20-30°), which was interpreted by Geonomik to represent cross-folding or core complex formation. Narrow pegmatite veins (< 1 m) were present at Eluvial Gully and the Highway prospects. Pegmatite veins at the Old Tin Mine varied from a few centimetres to 2-3 m, and displayed the "dome and keel" folding seen at Pegmatite Gully. Spodumene was identified at Pegmatite Gully in outcrop, and possible occurrence was noted at Eluvial Gully.

Geological field observations were in good agreement with the previous mapped geology.

Five samples were selected for petrographic study. Two samples were from Pegmatite Gully (including the spodumene-bearing pegmatite), and three samples from the Old Tin Mine area. Results of the petrographic study are pending.

Figure 9-2: A series of outcropping shallow easterly dipping spodumene-bearing pegmatites over a distance of 1 km. The pegmatite bodies vary in thickness of 1 to 3 m.



Source: Geonomik, 2021



Figure 9-3: Gently folded pegmatite outcrop (approximately 2 m wide) at Pegmatite Gully

Source: Geonomik, 2021



Figure 9-4: No outcrop is present on prospective areas, such as Area 2, located at the margin of the Moolyella monzogranite.

Source: Geonomik, 2021

9.2 Rock Chip Sampling

A total of twenty-eight rock samples were collected from the property and analysed for 23 elements, including lithium (Li), tin (Sn), tantalum (Ta), cesium (Cs), beryllium (Be), and rubidium (Rb). Each sample was described in the field prior to being sampled. Industry best practices were followed during the collection and dispatch of the samples. Standards and blanks were not employed during sampling. All material was assayed at NAGROM (Kelmscott, Western Australia). A summary of the assay results is tabulated in **Table 9-1**.

	Li (ppm)	Li₂O (%)	Sn (ppm)	Ta (ppm)	Cs (ppm)	Be (ppm)	Rb (ppm)
Min	10	0.00	2	1	4	2	95
Max	6190	1.33	629	109	240	189	8044
Average	566	0.13	137	28	46	45	1246
SD	1264	0.28	176	28	57	58	1504

Table 9-1: Summary statistics of select elements from rock samples

Twelve of the twenty-eight chip samples were collected at Pegmatite Gully (Figure 9-5), eight in Area 3 (the northwest of the permit), five at the Old Tin Mine, two in Eluvial Gully, and one sample at the Highway area. The highest lithium, tin, cesium, and rubidium concentrations were recorded from one spodumene-bearing pegmatite from Pegmatite Gully (1.33% Li₂O), and the second highest sample was 0.67% Li₂O from Eluvial Gully (**Table 9-2**). Each of the target areas contained samples with lithium concentrations greater than 0.1% Li₂O, with spodumene only identified in samples from Pegmatite Gully and Eluvial Gully. The commissioned petrography report will help determine which minerals host the lithium.

Sample	Area	Easting	Northing	Li ppm	Li₂O %	Sn ppm	Ta ppm	Cs ppm	Be ppm	Rb ppm
MY00001	5	799790	7657140	100	0.02	32	41	31	103	1491
MY00001 MY00003	6	801885			0.02	12	92	-		-
	-		7654852	20			-	49	149	1375
MY00005	6	801932	7654911	970	0.21	39	< 1	140	31	174
MY00006	6	801933	7654896	670	0.14	116	37	152	189	511
MY00007	6	801949	7654941	130	0.03	568	109	53	133	1064
MY00008	4	803255	7659245	240	0.05	34	13	16	17	504
MY00009	4	803255	7659245	3120	0.67	218	32	144	31	3038
MY00010	3	798122	7660947	80	0.02	11	3	16	5	416
MY00011	3	798126	7660938	70	0.02	505	27	23	72	819
MY00012	1	800730	7660926	90	0.02	64	6	14	3	945
MY00014	1	800721	7658370	1070	0.23	154	67	108	59	2105
MY00017	1	800729	7658422	90	0.02	162	32	26	23	1401
MY00019	1	801360	7658784	150	0.03	40	26	14	4	1038
MY00021	1	801080	7658633	460	0.10	80	22	28	7	1401
MY00022	1	801063	7658822	170	0.04	22	25	19	163	1155
MY00023	3	797656	7660995	750	0.16	122	22	49	98	1493
MY00028	3	798410	7660807	130	0.03	193	21	19	5	267
MY00029	3	798423	7660705	110	0.02	286	16	17	113	212
MY00030	1	800318	7660482	260	0.06	318	25	35	12	2212
MY00033	1	801124	7658915	130	0.03	29	39	20	2	1429
MY00034	1	801119	7659367	680	0.15	158	34	30	5	1274
MY00035	1	801051	7658902	6190	1.33	629	83	240	26	8044

Table 9-2: Significant assays from the chip sampling program

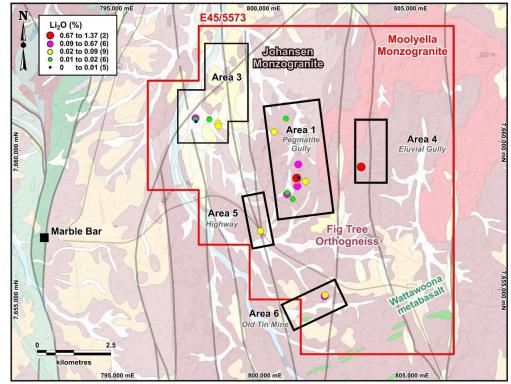


Figure 9-5: Location and results of rock chip sampling program.

Source: Archibald, 2021

9.3 Shallow Soil Sampling

Five soil samples were collected from the property and analysed for 33 elements, including gold. Each sample was described in the field prior to being sampled. Industry best practices were followed during the collection and dispatch of the samples. Standards and blanks were not employed during sampling. All material was assayed at NAGROM (Kelmscott, Western Australia). A summary of the assay results is tabulated in **Table 9-3**.

Four of the samples were collected from Pegmatite Gully (Area 1) and showed enrichment in tin (Figure 9-5). One sample was collected from Area 3. This latter sample contained the highest concentration of lithium (120 ppm). None of the samples contained gold concentrations greater than 2 ppb.

Sample	Area	Easting	Northing	Li ppm	Sn ppm	Ta ppm	Cs ppm	Be ppm	Rb ppm
MY00013	1	800732	7660875	60	714	34	18	70	910
MY00015	1	800731	7658400	60	99	14	11	38	372
MY00016	1	800729	7658422	90	65	16	13	9	366
MY00018	1	800765	7658441	70	143	90	11	11	331
MY00025	3	797657	7660962	120	38	12	15	16	447

Table 9-3: Significant assays from the chip summary program

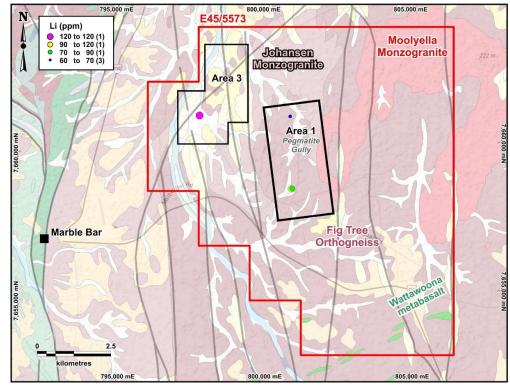


Figure 9-6: Location and results of limit soil sampling program.

Source: Archibald, 2021

9.4 Petrographic Study

Six rock samples were collected at three sites on the Property (Figure 9-7) by a geologist from Geonomik Pty Ltd. The samples were submitted to Pathfinder Exploration Pty Ltd (Cable Beach, WA) for petrographic analysis to determine mineral assemblage and identify lithium-bearing minerals, if present.

Pathfinder petrographers observed that the coarse-grained leucocratic pegmatite samples were dominated by quartz, potassium feldspar and plagioclase (Pathfinder, 2021). Samples 1, 2A, 2B, and 3 indicated that garnet \pm trace cassiterite appears to be represent an integral phase of the plagioclase \pm interstitial quartz component, and interpreted it as a late magmatic phase in the pegmatite host. The original biotite appeared to have been largely replaced by muscovite as part of this later phase.

Sample 4 was a late epidote vein that cut a leucocratic pegmatite. The pegmatite host did not contain cassiterite or garnet, but the epidote vein contained trace amounts of chalcopyrite.

Although apparently unmineralized, Sample 5 showed a relationship between muscovite and fine tabular plagioclase as a late phase in the coarse pegmatite host and is interpreted as a late magmatic to deuteric phase within the pegmatite. This assemblage is described as a "greisen" in the literature.

A diligent examination of the thin section samples did not identify spodumene or lepidolite. However, lithium-bearing mica could account for the elevated lithium concentrations seen the grab samples from the same areas.

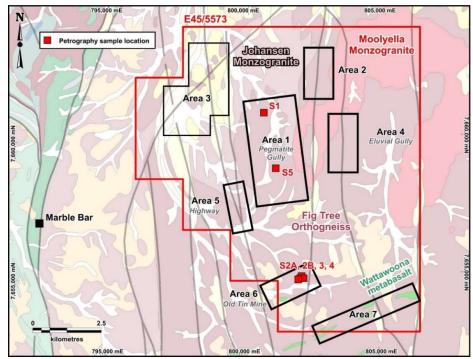



Figure 9-7: Petrography sample locations.

Source: Archibald, 2022

Figure 9-8: Photomicrograph of pegmatite Sample 3. Potassium feldspar (K spar), quartz (Q), plagioclase (pl), garnet (ga), and cassiterite (cs).



Source: Pathfinder, 2021

10 DRILLING

Lithium 1 have not performed any drilling on the Moolyella licence and the only recorded drilling for lithium mineralization took place in 2012 by Lithex Resources.

11 SAMPLE PREPARATION, ANALYSES & SECURITY

Lithium 1 have not performed any field work on the licence. When the field work begins, all industry best practices (including certified reference materials, blanks, and duplicate samples) will be followed.

12 DATA VERIFICATION

Due to the COVID-19 pandemic the author was unable to visit the Property to verify the geology of the area or to observe the field relationship of the known pegmatite mineralization. However, the geology of the Marble Bar was compiled from previous studies and remapped by the Geological Survey of Western Australia Survey (van Kranendonk *et al.*, 2006).

All geological information (maps, historic reports, and samples descriptions) were obtained from the Department of Mines open file system. These reports do not mention the insertion of blanks, standards, or field duplicates, making it difficult to gauge the accuracy of the geochemical data.

The author is generally satisfied that the information in this report from previous operators was true and accurate.

A field visit was performed by an independent qualified person, Arnel Mendoza (BSc, Member of the Australian Institute of Geoscientists), in July 2021. This work confirmed key geological rock types and field relationships, and sampled known pegmatite outcrops.

13 MINERAL PROCESSING & METALLURGICAL TESTING

This is an early-stage exploration project and to date no metallurgical testing has been undertaken.

14 MINERAL RESOURCE ESTIMATES

This section is not applicable at this time.

15 ADJACENT PROPERTIES

Marble Bar Lithium Project

The Marble Bar Lithium Project covers an area of 243 sq. km, and it is located immediately to the north of the Moolyella licence. The project is wholly owned by Global Lithium Resources Limited (ASX: GL1). Exploration in the 1980s identified several targets for pegmatite-hosted tin-tantalum mineralization. Extensive exploration for lithium started in the 2018 and in June 2020 an inferred maiden resource was reported based on the results of 91 RC drill holes for 12,284 m (**Table 23-1**; Jones and Cody, 2020).

Table	e 15-	1 : A	rcher N	/lineral R	lesources r	reported above a	cut-off	grade o	f 0.6%	Li ₂ O	(Jone:	s and Cody, 2020).
					_					- /		

Classification	Million tonnes	Li₂O (%)	Ta₂O₅ (ppm)	SnO₂ (ppm)
Indicated	-	-	-	-
Inferred	10.5	1.0	53	49
Total	10.5	1.0	53	49

The Inferred Resource Estimation was based on an initial 200 m line spacing, reduced to 100 m, over the 1600 m strike length and 800 m width of main resource, with holes spaced between 50 and 100 m. Drilling was typically to depths of approximately 150 m. Additional infill drilling at a spacing of 50 to 60 m will be required to estimate an Indicated Resource.

Several of the spodumene-bearing pegmatites modelled within the Archer Mineral Resource remain open both along strike and down dip. Exploration drilling carried out to the southeast of the Archer resource in 2022 identified additional spodumene-bearing pegmatites over a strike length of 500 m at the Lantern Prospect (Global Lithium, 2022). During the same drilling program, two additional zones of LCT pegmatites were also identified 1 and 3 km south of the Archer Mineral Resource. The widest recorded interval was 9 m @ 1.32% Li₂O and 59ppm Ta₂O₅ from 46 m (MBRC0364) and the highest grade was 7 m @ 1.67% Li₂O and 40 ppm Ta₂O₅ from 29 m (MBRC0318).

At Archer, mineralization occurs as a series of shallow dipping (40°) spodumene-bearing pegmatites that vary in thickness of 1 to 10 m, and strike in a north-south direction, within a metabasalt (amphibolite) unit of the North Star Basalt Group. The pegmatites are composed of feldspar-quartz-mica, with spodumene present as disseminated tabular or bladed crystals. Mineralization remains open along strike (north and south) and down dip (towards the east). Drilling has intercepted the pegmatite between 191 and 217 m, albeit only weakly mineralized, but with a width of 26 m. Notable intercepts from the drilling include:

- 19 m @ 1.2% Li₂O from 22 m (MBRT0041)
- 16 m @ 1.4% Li₂O from 37 m (MBRT0077)
- 15 m @ 1.3% Li₂O from 30 m (MBRT0035)
- 14 m @ 1.5% Li₂O from 64 m (MBRT0114)

The main difference between the geology at the Archer Deposit and the Moolyella licence is that the latter comprises of granitoid rocks and there is no evidence of greenstone belt lithologies. Lithium mineralization at Tabba Tabba, Pilgangoora (Pilbara Minerals, ASX:PLS) and Wodgina (Albermarle 60%, Mineral Resources ASX:MIN 40%) is present within greenstone lithologies, whereas the historic lithium-cesium-tantalum pegmatites and alluvial tin at Cooglegong were associated with Shaw Granitoid Complex.

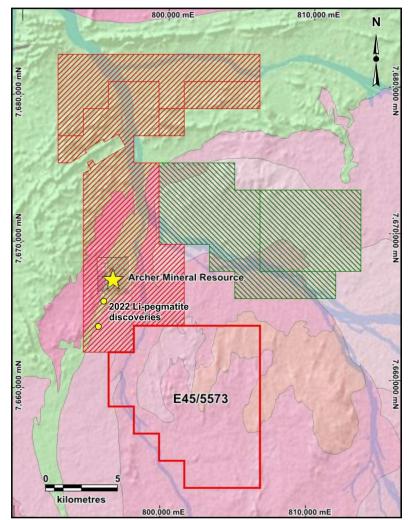


Figure 15-1: Location of the adjacent Marble Bar Project and Archer Mineral Resource (Global Lithium).

Source: Archibald (2021)

Cautionary statement: Investors are cautioned that the potential quantities indicated above, have not been verified by the author, and are not necessarily indicative of the mineralization on the Moolyella Property; it has been provided only for illustration purposes. At this time, there is insufficient public information to verify the information.

16 OTHER RELEVANT DATA & INFORMATION

SunMirror has completed three additional studies on the Moolyella Property related to the flora and fauna, and Aboriginal heritage considerations. The studies were i) Aboriginal Heritage Due Diligence Risk Assessment, ii) Basic Vertebrate Fauna Assessment, and, iii) Reconnaissance and Target Flora Assessment. These are all requirements to allow exploration to be performed in a culturally sensitive manner, and to identify any environmental issues related to the native flora and fauna.

Aboriginal Heritage Due Diligence Risk Assessment

Brad Goode & Associates Pty Ltd were commissioned to undertake a 'Due Diligence Risk Assessment' report under the Western Australian Aboriginal Heritage Act 1972 for proposed exploration project near Marble Bar. A project search was performed using the Department of Planning, Lands and Heritage (DPLH) and Aboriginal Heritage Inquiry System (AHIS) in June 2021 by Huxtable (2021). The results of the search identified five registered Aboriginal heritage sites and one heritage place located within the project tenement.

The five registered Aboriginal heritage sites are all archaeological sites (engraving, painting, artifact scatter, and grinding) and the sole heritage place contains both archaeological and ethnographic components (ceremonial and skeletal material/burial). However, Huxtable (2021) notes that other Aboriginal heritage sites are likely present on the tenement and additional work might be required to identify them, including consultation with the Nyamal People #1 WCD2019/010 Native Title Claim (NTC) group.

As a result of the desktop research, and an analysis of the landscape type where the exploration project is proposed, Huxtable (2021) concluded that exploration activity would likely constitute a <u>moderate</u> disturbance to a <u>minimally</u> to <u>moderately</u> altered landscape. Therefore, there is a medium risk of encountering unrecorded archaeological and ethnographic Aboriginal heritage sites or materials in the proposed Project Area.

A number of recommendations were made, including conducting an archaeological and ethnographic survey of the medium risk sections of the exploration project where ground disturbing (i.e., drilling and trenching) activities are proposed. If archaeological and ethnographic sites are identified during ground disturbance work, then it is recommended that the work should stop until the site is fully appraised.

Basic Vertebrate Fauna Assessment

Terrestrial Ecosystems Pty Ltd was engaged to undertake a preliminary site assessment and prepare a report that outlines the potential vertebrate fauna issues on the Mollyella tenement. The site reconnaissance visit was performed by Dr Scott Thompson on 16 February 2022. The aim of the visit was to assess variations in habitat types, the presence of habitat that would support conservation significant species, access, and habitat condition.

The report noted six faunal habit areas, which included: flat plains vegetated with sparse shrubs and spinifex; granite outcrops vegetated with spinifex; ephemeral creek lines; floodplains most vegetated with spinifex; dams and flooded areas; and disturbed areas and roadways.

Within the faunal habit areas multiple conservation significant species were identified from the site visit and a desktop assessment. These species included:

Birds: *Pezoporus occidentalis* (night parrot), *Falco hypoleucos* (Grey falcon), *Falco peregrinus* (Peregrine falcon), *Rostratula australis*(Australian painted-snipe); **Marsupials:** *Lagorchestes conspicillatus* (spectacled hare-wallaby), *Dasyurus hallucatus*(northern quoll), *Dasycercus blythi* (Brush-tailed mulgara), *Sminthopsis longicaudata* (Long-tailed dunnart), *Macrotis lagotis*(Greater bilby); **Rodents:** *Leggadina lakedownensis* (Lakeland Downs mouse), *Pseudomys chapmani* (Western pebble-mound mouse); **Bats:** *Rhinonicteris aurantia* (Orange leaf-nosed bat), *Macroderma gigas* (Ghost bat); **Reptiles:** *Liasis olivaceus barroni* (python)

The report concluded that exploration drilling on the tenement was unlikely to significantly impact any of these species unless the drilling is performed near the activity area of the species, or areas of domicile (caves or adits) in the case of bats. Prior to any exploration drilling an experienced zoologist should perform a more detailed inspection of conservation significant species in the immediate location of the drill sites and the access track.

Reconnaissance and Target Flora Assessment

Botanica Consulting Pty Ltd (Botanica) was commissioned by Lithium 1 Pty. Ltd. to undertake a reconnaissance and targeted flora/ vegetation survey of their Mollyella project area (Jennings, 2022). A desktop study of publish scientific papers, government documents, and GIS databases concluded:

- No Threatened Ecological Community occur within 40 km of the survey area
- No Priority Ecological Communities containing additional significant vegetation assemblages were noted in the survey area
- Vegetation associations within the survey area retain >99% of their pre-European extent, and development within the survey area will not significantly reduce the current extent of these vegetation associations
- No Environmentally Sensitive Areas were identified within the survey area

- No wetlands of international importance (Ramsar Wetlands) or national importance (Australian Nature Conservation Agency Wetlands) are within the survey area
- No gazetted conservation reserves within the survey area

The initial desktop study was follow-ed up by a site visit in May 2022 by Botanica staff - Jim Williams (Director/Principal Botanist) and Jennifer Jackson (Senior Botanist). The field survey identified 44 vascular flora taxa within the survey area. These taxa represented 141 genera across 16 families, with the most diverse families being *Fabaceae* (16 species), followed by *Malvaceae*, *Myrtaceae* and *Poaceae* (four species each). Dominant genera include *Acacia* (nine species), *Senna* (three species) and *Eucalyptus*, *Grevillea* and *Triodia* (two species each). Five weed species were also identified, but none are listed as Declared Pests on the Western Australian Organism List.

No Threatened, Priority or otherwise significant <u>flora species</u> were identified within the survey area. No Threatened, Priority or otherwise significant <u>ecological communities</u> were identified within the survey area. The only flora clearing activity that is of concern is the altering of water course or artificial surface water bodies (tailings dams). Additional investigation might be required if any exploration work will adversely affect these areas.

The conclusion of the three studies were that it was unlikely that a serious disruption to flora, fauna, or Aboriginal Heritage site would occur during ground based mineral exploration work. However, caution must be exercised during ground disturbance work, and additional studies might be warranted as exploration or development progresses.

17 INTERPRETATIONS & CONCLUSIONS

The Moolyella Property has undergone over 120-years of exploration almost exclusively focused on alluvial and eluvial cassiterite, and only limited exploration focused on lithium in the last decade. Previous lithium exploration has focused on geological mapping and surface lithogeochemical sampling, with drilling taking place on two areas on the licence. The known pegmatites are shallow dipping and discontinuous over depths greater than 200 m, meaning they are difficult to trace in an area covered by thick overburden. To overcome these difficulties, it is necessary to employee airborne geophysics (magnetic and radiometric) to fully appraise the subsurface geology, which should be followed up by auger/air core drilling to penetrate the eluvium, or RC drilling to test the bedrock targets. Appraisal of surface and underground geochemical data will help determine the most likely location for a potential mineral resource.

The Moolyella property show features that are considered important to the exploration for spodumene (Li-Cs-Ta) pegmatites, including:

- Underlain by a highly evolved monzogranite
- Intrusive rocks emplaced into country rocks at a deep crustal level
- Abundance of pegmatite swarms following clearly define corridors, suggesting a structural control on emplacement
- Presence of lepidolite-bearing pegmatite outcrops and drill intercepts on the property, and spodumene-bearing proximal to the licence and similar lithologies

The mineralization found to date on the Moolyella property and adjacent properties indicates that it is highly likely that additional bedrock lithium pegmatites are present, including spodumenebearing ones, especially to the south of Pegmatite Gully and Eluvial Gully, where much of the previous work has focused. The shallow dipping nature if the pegmatite sheets suggest that there might not be a surface representation of mineralization, i.e., the targets might be blind.

The author is of the opinion that the present study has met the original objective of determining if the property has merit and the possibility of hosting an economic lithium resource.

The property is considered an early-stage exploration project ("greenfield") and the significant risk for this project is the same as all other early-stage exploration properties in that there may be no economic mineral resource. As of the effective date of this report the author is not aware of any other significant risks that could affect, access, mineral title, ability to obtain permits, ability to undertake exploration, or the general economic viability of the property.

18 RECOMMENDATIONS

Most of the previous exploration has focused on identifying alluvial and eluvium tin mineralization, and little material work has been performed on a tenement wide scale to fully appraise the lithium pegmatite potential of the tenement. Spodumene-bearing pegmatites have been identified on adjacent tenements underlain by similar geology, and by using multidisciplinary approach different exploration involving geological mapping, geochemical sampling, remote sensing, and airborne geophysics it is anticipated that viable drilling targets will be identified for follow-up work.

It is recommended that exploration of the Moolyella tenement should include the following two phases of activities.

Phase 1

- Perform airborne geophysics (magnetic, and radiometric) surveys to identify igneous/ metasedimentary contacts, potential faults zones, and areas of pegmatite bodies
- General float/outcrop prospecting and geological mapping on other potentially anomalous areas
- Mineralogical study of pegmatites to determine the lithium bearing minerals (petrography and XRD)

The expected total cost for Phase 1 is €148,500.

Phase 2

If warranted, reverse circulation drilling should be employed to test bedrock targets associated with the most promising auger/air core geochemistry targets. The total cost for Phase 2 drilling (totaling 1,000 m) is €421,200.

In total, the cost of this work is expected to be approximately €569,700. A summary of the expenditure break-down is presented in Table 26-1.

 Table 18-1: Summary of Proposed Expenditure

Phase 1			
Work Programme			
Project management			
Airborne geophysics (magnetic / radiometrics) + processing			
General prospecting	15,000		
Petrographic / XRD study	5,000		
Assay costs	10,000		
General and administrative (flights, accommodation, vehicle rental, etc)			
Subtotal			
Contingency 10%	13,500		
Total Phase 1	€148,500		

Phase 2 (if warranted)			
Work Programme	Cost (€)		
Project management	24,000		
RC drilling (1,000 m)	174,000		
Geology team	75,600		
Assay costs	79,200		
General and administrative (flights, accommodation, vehicle rental, etc)			
Subtotal			
Contingency 10%	32,400		
Total Phase 2	€421,200		

Total (Phase 1 & 2) €569,700

19 REFERENCES

Archibald, S. M. 2021. NI 43-101 Technical Report on the Moolyella Lithium Property, Western Australia. Prepared for SunMirror AG, 36pp.

Barley, M. E. 1997. Pilbara Craton, in De Wit, M.J., and Ashwal, L.D., eds., Greenstone belts: Oxford, Clarendon Press, p. 657–664.

Blewett, R. S. 2002. Archaean tectonic processes: a case for horizontal shortening in the North Pilbara Granite-Greenstone Terrane, Western Australia. Precambrian Research, 113, 87–120.

Bliss, J. D. and Menzies, W. D. 1995. Preliminary Grade and Volume Model of Alluvial Sn-Au Placers. USGS Open File Report 95-649, 14pp.

Blockley, J. G. 1980. The Tin Deposits of Western Australia, Geological Survey of Western Australia, Mineral Resource Bulletin 12, 184pp.

Borg, B. 2012. Combined Annual Report E 45/3172 & E45/3424 Moolyella. Lithex Resources Limited, 30pp.

Borg, B. 2014. Final Surrender Report E 45/3172 & E45/3424 Moolyella. Lithex Resources Limited, 28pp.

Borg, B. 2015. Combined Annual Report P45/2845, P45/2846 and P45/2847 Moolyella. Lithex Resources Limited, 15pp.

Bourke, B. G. 2014. Exploration Licence 45/2273 Surrender Report 2014. Altura Exploration Pty Ltd, 12pp.

Bradley, D. C., McCauley, A. D., and Stillings, L. M. 2017a. Mineral-Deposit Model for Lithium-Cesium-Tantalum Pegmatites. U.S. Geological Survey Scientific Investigations Report 2010–5070–0, 48 pp.

Bradley, D.C., Stillings, L.L., Jaskula, B.W., Munk, LeeAnn, and McCauley, A.D., 2017b, Lithium, Chap. K of Schulz, K.J., DeYoung, J.H., Jr., Seal, R.R., II, and Bradley, D.C., eds., Critical mineral resources of the United States—Economic and environmental geology and prospects for future supply: U.S. Geological Survey Professional Paper 1802, p. K1– K21, https://doi.org/10.3133/pp1802K

Cerny P. 1993. Rare-element granitic pegmatites. Part 1: Anatomy and internal evolution of pegmatite deposits. Geoscience Canada. 18(2):49-67.

Cerny P, Blevin PL, Cuney M, London D. 2005. Granite-related ore deposits. In: Hedenquist JW, Thompson JFH, Goldfarb RJ, Richards JP, editors. Economic Geology one hundredth anniversary volume, 1905-2005. Littleton (CO): Society of Economic Geologists. p. 337-370.

Champion, D.C., and Smithies, H., 1998, Archaean granites of the Pilbara and Yilgarn cratons. Australian Geological Survey Organisation Record 1998/33, 24–25.

Collerson, K. D. and McCulloch, M. T. 1983. Field and Sr-Nd isotopic constraints on Archean crust and mantle evolution in the East Pilbara Block, Western Australia. Abstract, 9th Australian Geological Convention, 167-168.

Cornelius, L. 2018. Annual Mineral Exploration Report, E45/4462, Moolyella Project, for the period 19/04/2017 to 18/04/2018. Duketon Consolidated Pty Ltd, 26pp.

Geonomik, 2021. Field Assessment Report on E45/5573, Moolyella Lithium Property, Western Australia. SunMirror AG Internal Report, 45 pp.

Giles, M. 2019. Annual Mineral Exploration Report, E45/4462, Moolyella Project, for the period 19/04/2018 to 18/04/2019. Duketon Consolidated Pty Ltd, Annual Assessment Report, 18pp.

Global Lithium, 2022. New lithium bearing pegmatite at Marble Bar lithium project. Company press release, August 1.

Griffin, T.J., 1990, North Pilbara granite-greenstone terrain: Geology and mineral resources of Western Australia: Western Australian Geological Survey Memoir 3, 128–157.

Hickman A. H. and Lipple, S. L. 1978. Marble Bar Western Australia Sheet SF 50-08. Geological Survey of Western Australia, 1:250 000 Geological Series Explanatory Notes.

Huxtable, L. 2021. Aboriginal heritage due diligence risk assessment advice for an exploration project in tenement E 45/5573 at Marble Bar in the Shire of East Pilbara, Western Australia. Internal report prepared by Brad Goode & Associates report submitted to Lithium 1, 65pp.

Jennings, K. 2022. Reconnaissance and Targeted Flora Assessment of the Marble Bar Project. Internal report prepared by Botanica Consulting for Lithium 1, 52pp.

Jones, S. 2017. Annual Mineral Exploration Report, E45/4462, Moolyella Project, for the period 19/04/2016 to 18/04/2017. Externa Resources Ltd, 49pp.

McKenna, D. 1993. Final Report on Exploration Licence 45/1275 Moolyella, WA. Jervois Mining, 20pp.

Muller A, Romer RL, Pedersen R-F. 2017. The Sveconorwegian pegmatite province – thousands of pegmatites without parental granites. The Canadian Mineralogist. 55(2):283-315.

Pathfinder Exploration Pty Ltd 2021. Petrography of pegmatite samples from Moolyella. SunMirror AG / Lithium 1 Internal Report, 13 pp.

Pidgeon, R. T. 1978. 3450 m.y. old volcanics in the Archaean layered greenstone succession of the Pilbara Block, Western Australia. Earth and Planetary Science Letters, 37, 423–428.

Smithies R. H., Champion D. C., van Kranendonk M., Howard H. M., Hickman A. H. 2005. Modern-style subduction processes in the Mesoarchaean; geochemical evidence from the 3.12 Ga Whundo intra-oceanic arc. Earth Planetary Science Letters, 231, 221–237.

Sweetapple, M.T. 2000. Characteristics of Sn-Ta-Be-Li-industrial mineral deposits of the Archaean Pilbara Craton, Western Australia. Australian Geological Survey Organisation Record 2000/44, 54pp.

Sweetapple, M. T. and Collins, P. L. F. Genetic Framework for the Classification and Distribution of Archean Rare Metal Pegmatites in the North Pilbara Craton, Western Australia. Economic Geology, 97, 873-895.

Terrestrial Ecosystems. 2022. Basic Vertebrate Fauna Assessment Moolyella Exploration Project, Pilbara. Prepared for: Lithium1 Pty Ltd (SunMirror AG). Internal company document, 70pp.

Trautman, R. L. 2013. Exploration Licence 45/2273 Annual Report 2013. Altura Exploration Pty Ltd, 13pp.

van Kranendonk M. J., Hickman A.H., Smithies R. H., Williams I. R., Bagas L., Farrell T. R. 2006. Revised lithostratigraphy of Archean supracrustal and intrusive rocks in the northern Pilbara Craton, Western Australia. Geological Survey of Western Australia Record, 15, 63pp.

Williams, I. S. and Collins, W. J. Granite-greenstone terranes in the Pilbara Block, Australia, as coeval volcoplutonic complexes; evidence from U-Pb zircon dating of the Mount Edgar Batholith. Earth and Planetary Science Letters, 97, 41–53

Certificate of Qualified Person

I, Sandy M. Archibald, P. Geo., am a consulting geologist at Aurum Exploration Services (Canada) Limited, Durham Corporate Centre, 105 Consumers Drive, Whitby, Ontario, Canada, as an author of this report entitled "Update to a NI 43-101 Technical Report on the Moolyella Lithium Property, Western Australia" dated October 1, 2022, prepared for Technology Minerals Limited (the "Issuer"), do hereby certify that:

1. I am a Principal Consultant Geologist with Aurum Exploration Services (Canada) Limited.

2. I graduated with a B.Sc. (Hons) degree in Geology from University of Glasgow in 1992, was awarded an M.Sc. degree in Geology from Memorial University of Newfoundland in 1995, and a Ph.D. in Economic Geology from McGill University, Montreal, Canada in 2002.

3. This certificate applies to the technical report entitled "Update to a NI 43-101 Technical Report on the Moolyella Lithium Property, Western Australia" dated October 1, 2022 ("Technical Report") prepared for the Issuer.

4. I have been employed in my profession by Aurum Exploration Services since completing my final postgraduate degree in 2002. My relevant experience includes designing and implementing mineral exploration programs for a variety of commodities and deposit types, including pegmatite-hosted and intrusion related mineral systems (UK, Ireland, Sweden, Czech Republic, Mauritania, and Canada).

5. I am a member of the European Federation of Geologists (Title No. 873), I am a Professional Geologist (Title No. 193) associated with the Institute of Geologists of Ireland, and a Professional Geologist (Title No. 2860) associated with Professional Geoscientists Ontario. I am also a Fellow of the Society of Economic Geologists, and a Member of the Society for Geology Applied to Mineral Deposits.

6. I have read the definitions of "Qualified Person" set out in in National Instrument 43-101 – Standards of Disclosure for Mineral Projects ("NI 43-101") and certify that by reason of my education, affiliation with a professional association (as defined in NI 43-101) and past relevant work experience, I fulfil the requirements to be a "Qualified Person" for the purposes of NI 43-101.

7. Due to travel restrictions related to COVID-19, I have been unable to visit the Property.

8. I am taking responsibility for all sections of the Technical Report.

9. I am independent of the Issuer applying all the tests in Section 1.5 of NI 43-101.

10. I am independent of the Vendor and the property that is the subject of the Technical Report.

11. I have had no prior involvement with the property that is the subject of the Technical Report.

12. I have read NI 43-101 and NI 43-101F1 and the Technical Report has been prepared in compliance with that instrument and form.

13. As of the effective date of the Technical Report, to the best of my knowledge, information and belief, the Technical Report contains all scientific and technical information that is required to be disclosed to make the Technical Report not misleading.

"Signed Sandy M. Archibald"

EurGeol Dr. Sandy M. Archibald, P.Geo.

DATED this 1 day of October, 2022.

